TRAFFIC REGULATION ORDER (TRO) CONSULTATION

MDS8009MM - Cuckfield Road & Various, Hurstpierpoint

7/12/23 - 4/1/24

Contents

| Notice | Page 2 |
|-----------------------------|-----------|
| Statement of Reasons | Page 3 |
| Draft Order | Page 5 |
| Plans - existing & proposed | Page 7-22 |

West Sussex County Council ((Mid Sussex District) (Parking Places & Traffic Regulation) (Consolidation No.2) Order 2006)

(Hurstpierpoint: Cuckfield Road and Various Roads Amendment) Order 2024

NOTICE is hereby given that West Sussex County Council proposes to make a permanent Traffic regulation Order under the provisions of the Road Traffic Regulation Act 1984, the effect of which will be as follows:

To prohibit waiting at any time (introduce new/additional double yellow lines) at the junctions of Cuckfield Road with: Marchants Road, Fairfield Crescent, Manor Road, Western Road and Iden Hurst, on various lengths of Brighton Road, on lengths of Reeds Lane at its junction with London Road and on lengths of Pitt Lane.

To introduce a formalised bus stop clearway applying 7am to 7pm on the north side of High Street immediately east of its junction with Brighton Road, to change the restriction on the loading bay on the southern side of High Street west of its junction with Pitts Lane to loading/unloading by any vehicle at any time, to introduce a short length of restriction prohibiting waiting, loading and unloading on the southern side of High Street immediately west of its junction with Pitts Lane and to amend the length of various waiting restrictions on South Avenue.

Full details of the proposals in this notice can be viewed on the Traffic Regulation Order page of the <u>West Sussex County Council website</u>. The website includes a response form for any comments or objections.

People without access to a computer who wish to view details of the scheme should telephone the West Sussex County Council Contact Centre on 01243 642105 to receive the documents by post.

Any comments or objections about the proposal must be received before 4 January 2024. These may be submitted via the response form on the website mentioned above, by e-mail to tro.consultation@westsussex.gov.uk or in writing to TRO Team, West Sussex County Council, The Grange, Tower Street, Chichester, PO19 1RH. For legal reasons, only correspondence including a full name and address will be considered. Please quote reference MDS8009-MM in all correspondence.

Dated this 7th day of December 2023. Director of Law & Assurance, County Hall, Chichester.

West Sussex County Council ((Mid Sussex District) (Parking Places & Traffic Regulation) (Consolidation No.2) Order 2006)

(Hurstpierpoint: Cuckfield Road and Various Roads Amendment) Order 2024

Statement of Reasons for Proposing to Make the Order

West Sussex County Council proposes to make a permanent Traffic Regulation Order that will introduce new or amended parking restrictions on various roads in Hurstpierpoint as follows:

To prohibit waiting at any time (introduce new/additional double yellow lines) at the junctions of Cuckfield Road with: Marchants Road, Fairfield Crescent, Manor Road, Western Road and Iden Hurst, on various lengths of Brighton Road, on lengths of Reeds Lane at its junction with London Road and on lengths of Pitt Lane.

To introduce a formalised bus stop clearway applying 7am to 7pm on the north side of High Street immediately east of its junction with Brighton Road, to change the restriction on the loading bay on the southern side of High Street west of its junction with Pitts Lane to loading/unloading by any vehicle at any time, to introduce a short length of restriction prohibiting waiting, loading and unloading on the southern side of High Street immediately west of its junction with Pitts Lane and to amend the length of various waiting restrictions on South Avenue.

Hurstpierpoint & Sayers Common Parish Council have submitted a community highway scheme application for various alterations to parking restrictions in Hurstpierpoint, intended to improve visibility at various junctions and resolve problems where parked cars obstruct visibility and the passage of traffic. Alterations to restrictions are also proposed to provide more on-street parking in South Avenue.

The new order is therefore proposed to avoid danger to persons or other traffic using the affected lengths of roads, to facilitate the passage of traffic and to preserve or improve the amenities of the area through which the roads run.

The table below provides an index of the drawing numbers on which the amendments enacted by this Order are shown.

Director of Law & Assurance 8 November 2023 MDS8009-MM

| Affected Road | Drawing number |
|---------------|----------------------|
| Brighton Road | TO2716SEN, TO2816SWN |

| Cuckfield Road/Fairfield Crescent | TQ2816NWN, TQ2817SWS |
|-----------------------------------|----------------------|
| Cuckfield Road/Iden Hurst | TQ2817SWS |
| Cuckfield Road/Manor Road | TQ2816NWS |
| Cuckfield Road/Marchants Road | TQ2816NWN |
| Cuckfield Road/Western Road | TQ2817SWN, TQ2817SWS |
| High Street | TQ2816SWN |
| Pitt Lane | TQ2816SWN |
| Reeds Lane | TQ2618SES |
| South Avenue | TQ2816SWN, TQ2816SWS |

WEST SUSSEX COUNTY COUNCIL ((MID SUSSEX DISTRICT) (PARKING PLACES & TRAFFIC REGULATION) (CONSOLIDATION NO.2) ORDER 2006)

(HURSTPIERPOINT: CUCKFIELD ROAD AND VARIOUS ROADS AMENDMENT) ORDER 2024

West Sussex County Council in exercise of their powers under Sections 1 (a) 2 (1) and (2), 4 (2), 45. 46. 49 and 53 and Part IV of Schedule 9 of the Road Traffic Regulation Act 1984 ("the Act") as amended and of all other enabling powers and after consultation with the Chief Officer of Police in accordance with Part III of Schedule 9 to the Act hereby make the following Order:-

- The Order shall come into operation on the ***** day of ***** 2024 and may be cited as "West Sussex County Council) ((Mid Sussex District) (Parking Places & Traffic Regulation) (Consolidation No.2) Order 2006) (Hurstpierpoint: Cuckfield Road and Various Roads Amendment) Order 2023".
- 2. The "West Sussex County Council ((Mid Sussex District) (Parking Places & Traffic Regulation) (Consolidation No.2) Order 2006" is hereby amended by the replacement of the plans specified in the First Schedule to this Order, with the plans specified in the Second Schedule, attached hereto.
- 3. The "West Sussex County Council ((Mid Sussex District) (Parking Places & Traffic Regulation) (Consolidation No.2) Order 2006" is hereby amended by the addition of the plans specified in the Third Schedule to this Order, attached hereto.

FIRST SCHEDULE Plans to be Replaced

TQ2716SEN (Issue Number 3)

TQ2816NWN (Issue Number 1)

TQ2816NWS (Issue Number 6)

TQ2816SWN (Issue number 6)

TQ2816SWS (Issue Number 3)

SECOND SCHEDULE Replacement Plans

TQ2716SEN (Issue Number 4)

TQ2816NWN (Issue Number 2)

TQ2816NWS (Issue Number 7)

TQ2816SWN (Issue number 7)

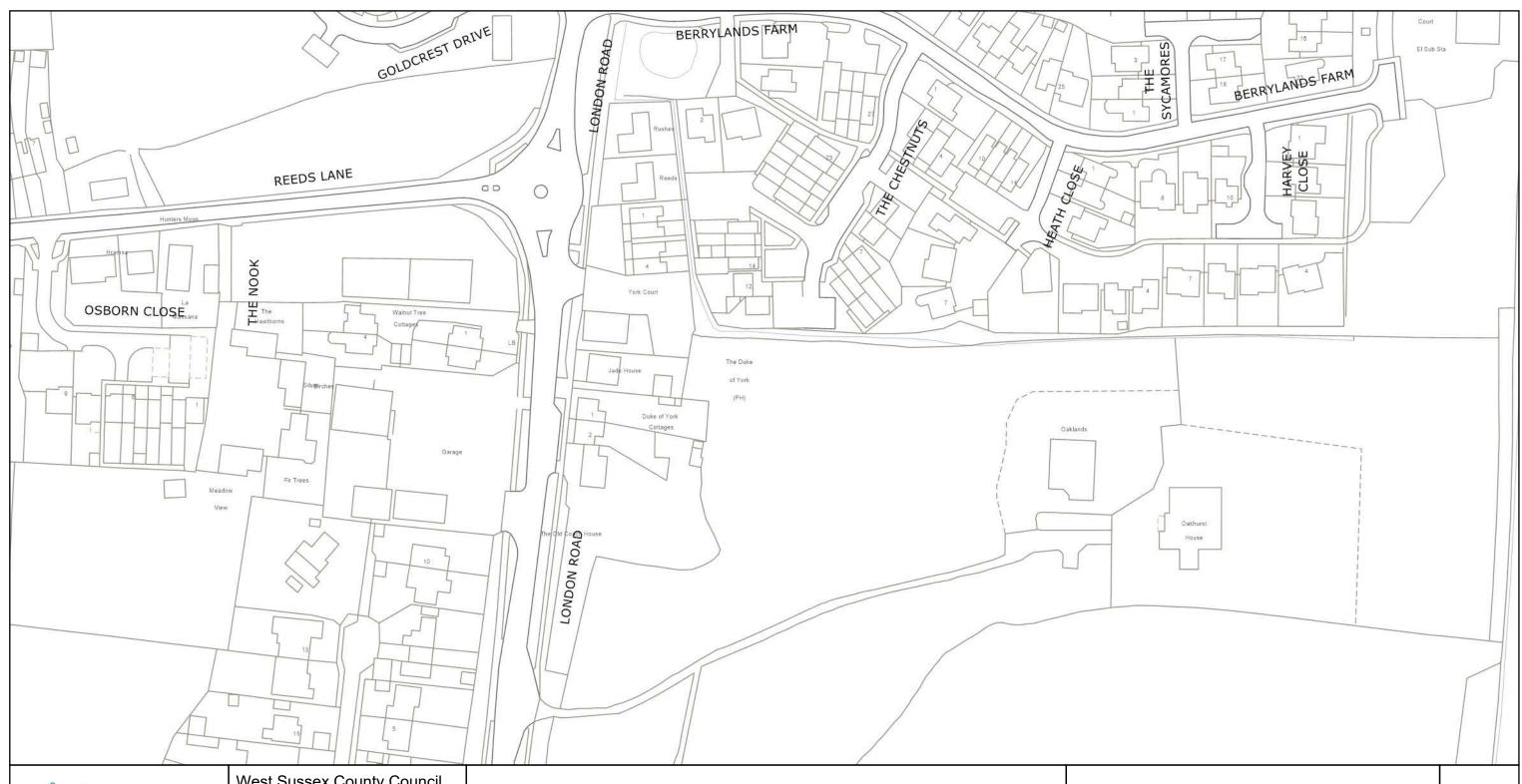
TQ2816SWS (Issue Number 4)

THIRD SCHEDULE Plans to be added

TQ2618SES (Issue Number 1) TQ2817SWN (Issue Number 1) TQ2817SWS (Issue Number 1)

For and on behalf of WEST SUSSEX COUNTY COUNCIL

| Authorised Signatory: | |
|-----------------------|--|
| NAME: | |
| DATE MADE: | |
| MDS8009-MM | |





West Sussex County Council Highways & Transport The Grange Tower Street Chichester West Sussex PO19 1RH

MID SUSSEX DISTRICT: HURSTPIERPOINT AND SAYERS COMMON

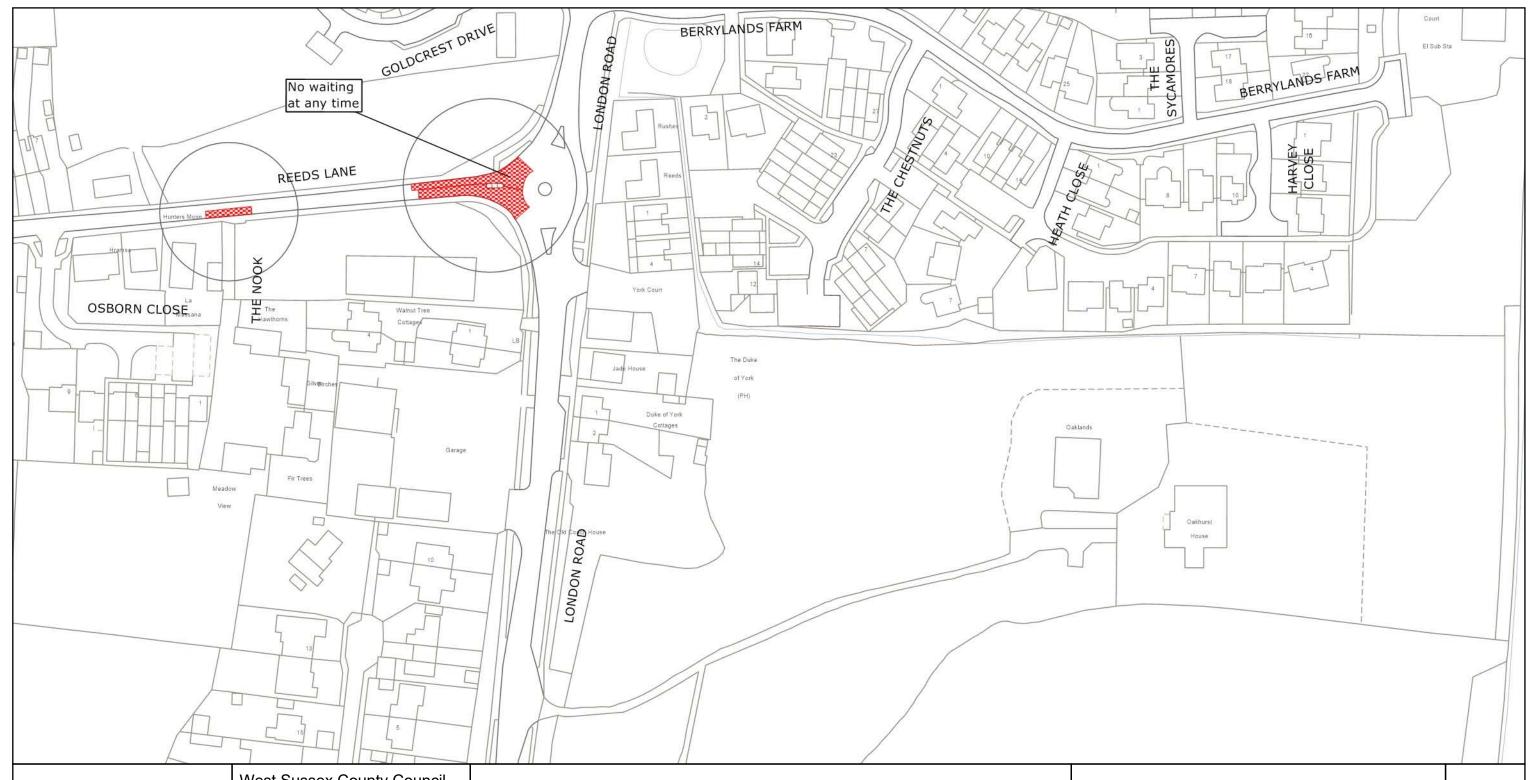
NO EXISTING WAITING RESTRICTIONS

© Crown copyright and database rights 2023 OS AC0000849983. You are permitted to use this data solely to enable you to respond to, or interact with, the organisation that provided you with the data. You are not permitted to copy, sub-license, distribute or sell any of this data to third parties in any form.

TILE REF NO: TQ2618SES

SHEET ISSUE NO SHEET ACTIVE FROM -







West Sussex County Council Highways & Transport The Grange Tower Street Chichester West Sussex PO19 1RH

MID SUSSEX DISTRICT: HURSTPIERPOINT AND SAYERS COMMON

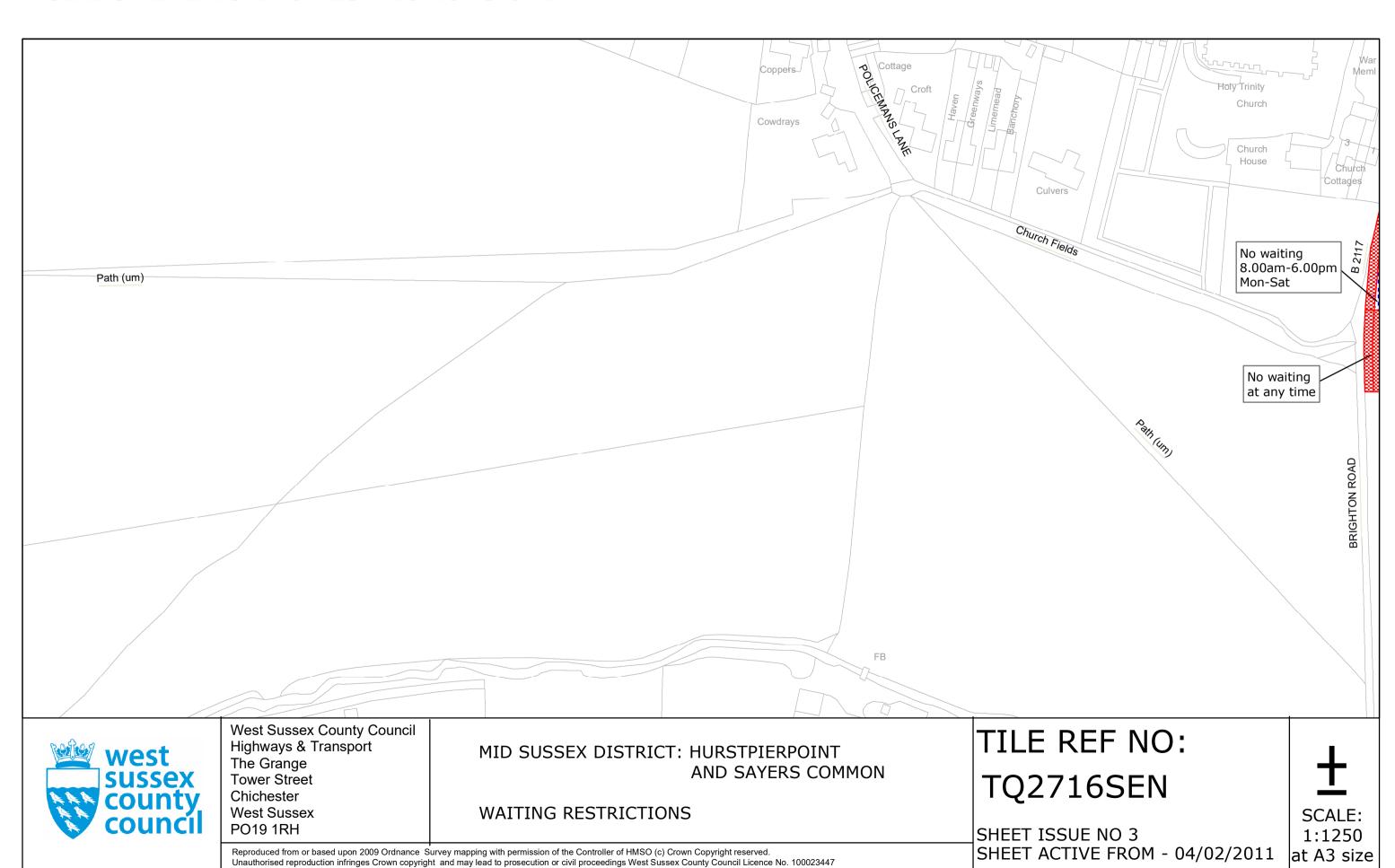
PROPOSED WAITING RESTRICTIONS (10.11.2023)

© Crown copyright and database rights 2023 OS AC0000849983. You are permitted to use this data solely to enable you to respond to, or interact with, the organisation that provided you with the data. You are not permitted to copy, sub-license, distribute or sell any of this data to third parties in any form.

TILE REF NO: TQ2618SES

SHEET ISSUE NO 1_MDS8009 SHEET ACTIVE FROM - DD.MM.YYYY









West Sussex County Council Highways & Transport The Grange Tower Street Chichester West Sussex PO19 1RH

MID SUSSEX DISTRICT: HURSTPIERPOINT AND SAYERS COMMON

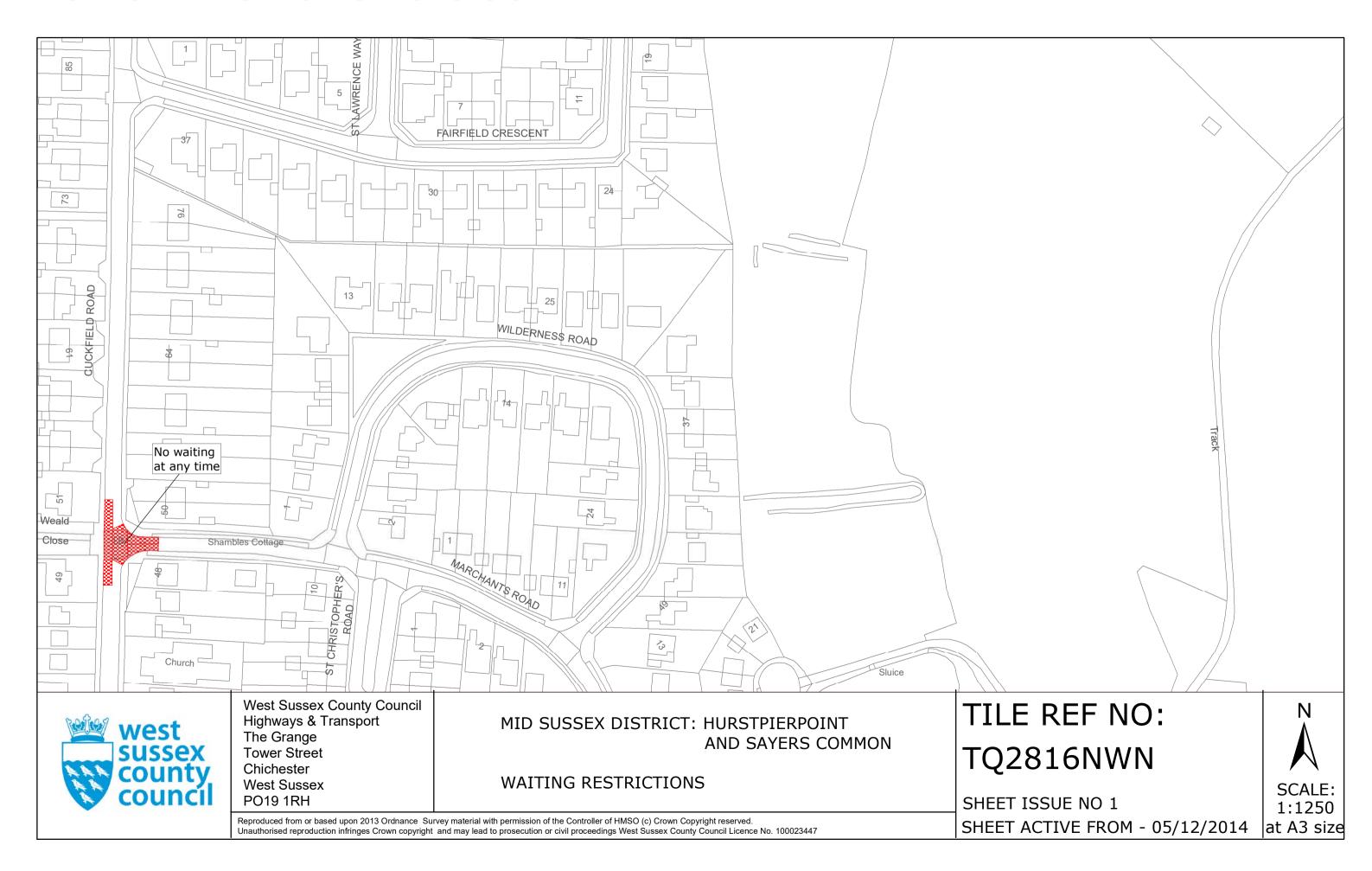
PROPOSED WAITING RESTRICTIONS (23.10.2023)

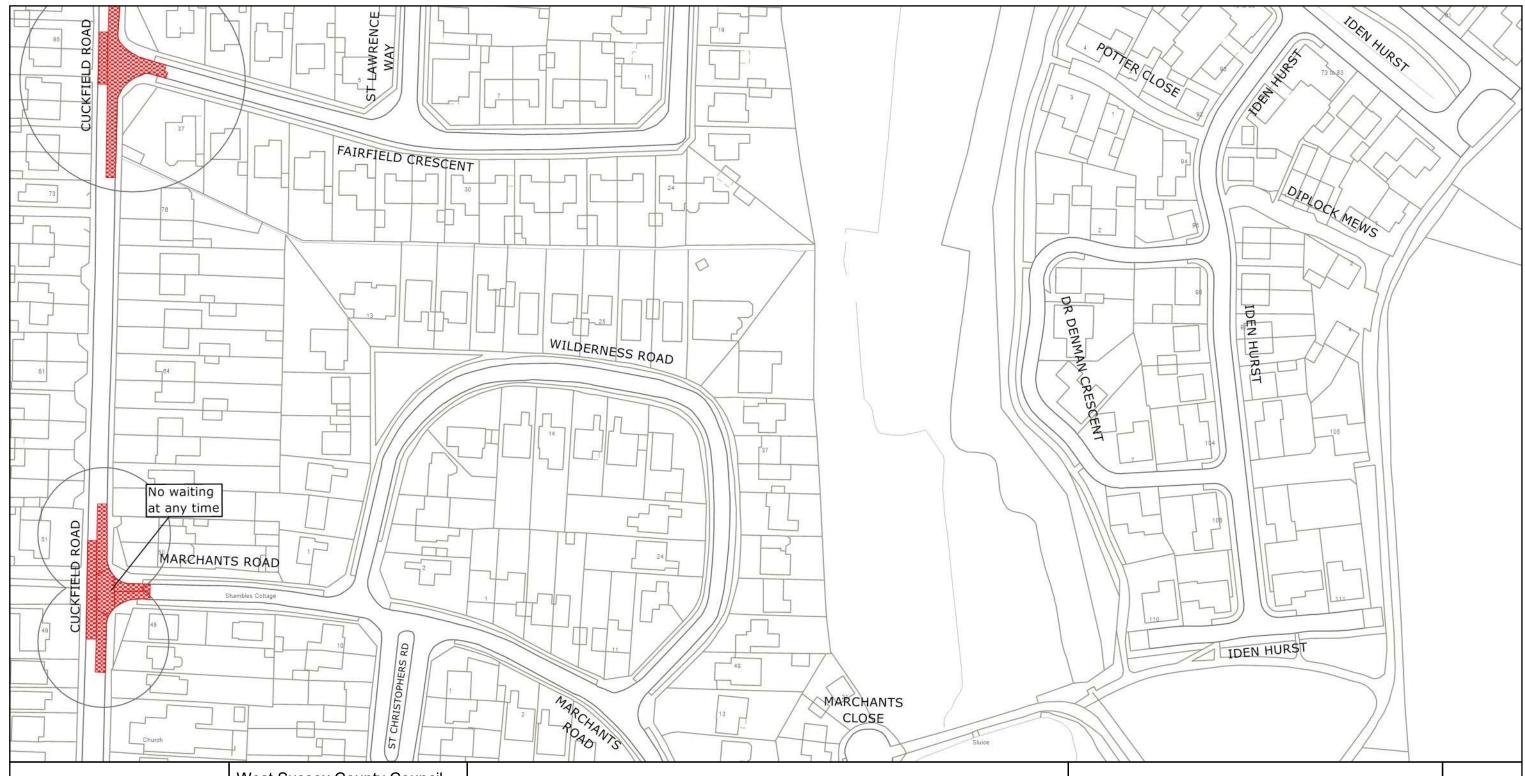
© Crown copyright and database rights 2023 OS AC0000849983. You are permitted to use this data solely to enable you to respond to, or interact with, the organisation that provided you with the data. You are not permitted to copy, sub-license, distribute or sell any of this data to third parties in any form.

TILE REF NO: TQ2716SEN

SHEET ISSUE NO 4_MDS8009 SHEET ACTIVE FROM - DD.MM.YYYY









West Sussex County Council Highways & Transport The Grange Tower Street Chichester West Sussex PO19 1RH

MID SUSSEX DISTRICT: HURSTPIERPOINT AND SAYERS COMMON

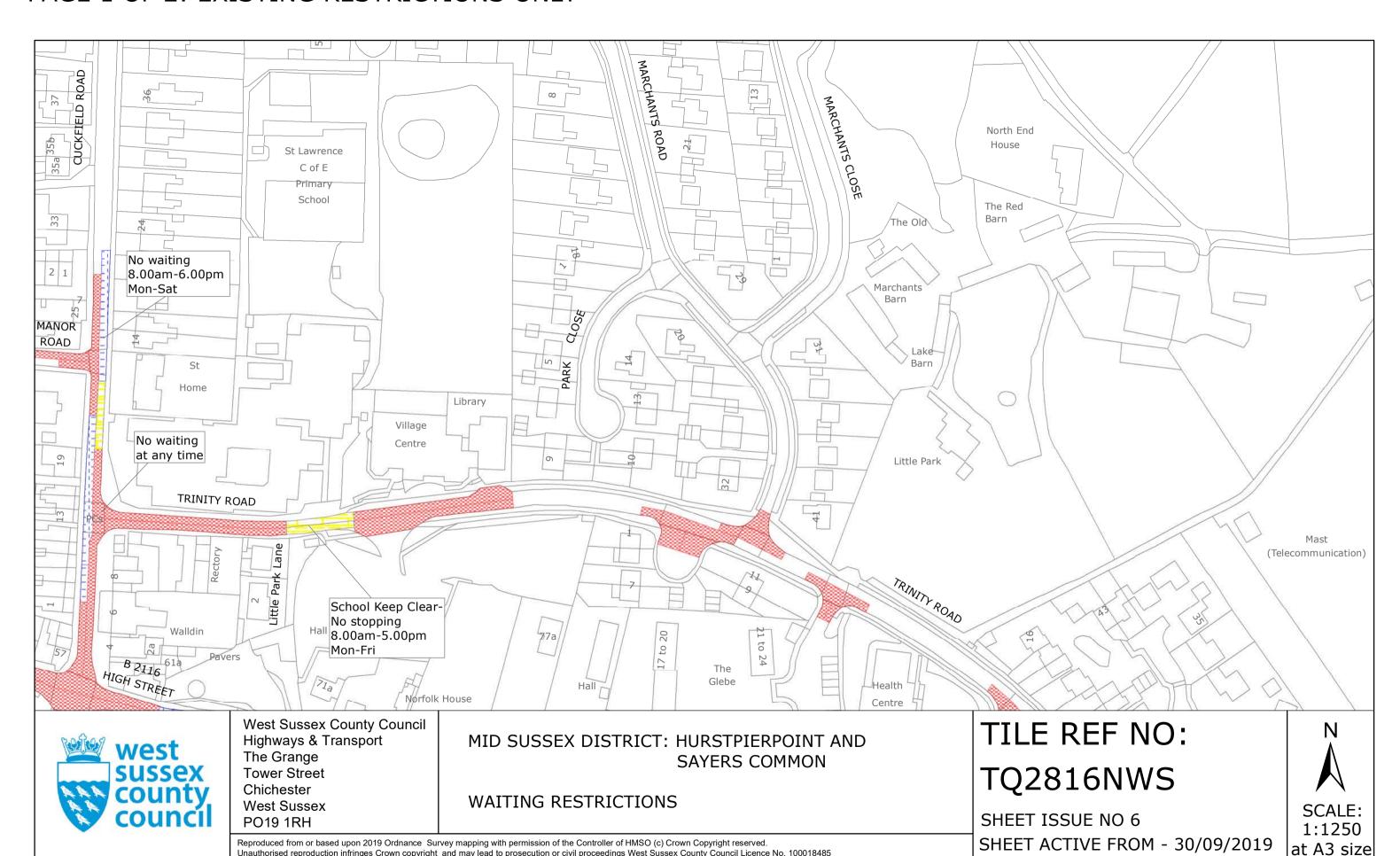
PROPOSED WAITING RESTRICTIONS (23.10.2023)

© Crown copyright and database rights 2023 OS AC0000849983. You are permitted to use this data solely to enable you to respond to, or interact with, the organisation that provided you with the data. You are not permitted to copy, sub-license, distribute or sell any of this data to third parties in any form.

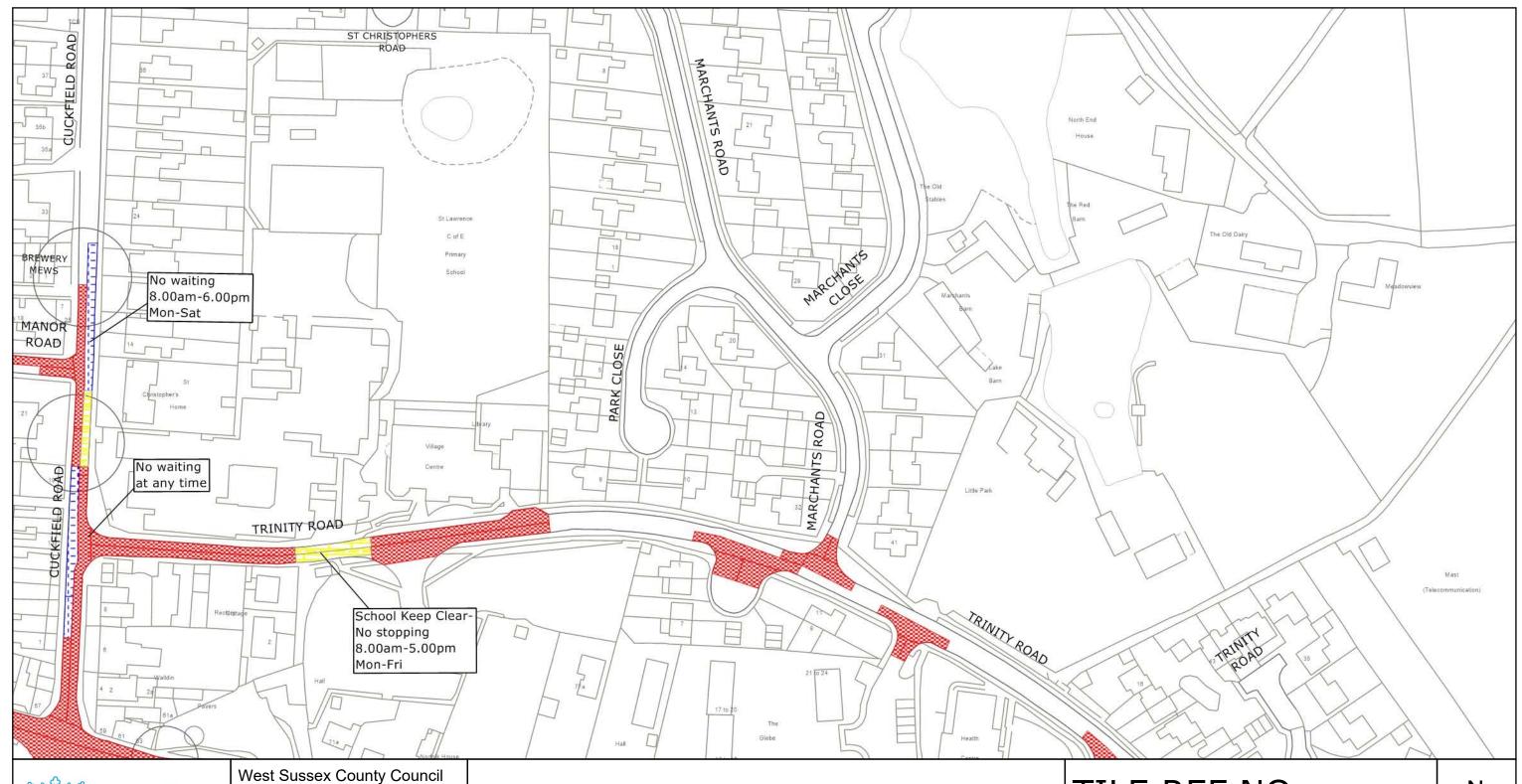
TILE REF NO: TQ2816NWN

SHEET ISSUE NO 2_MDS8009 SHEET ACTIVE FROM - DD.MM.YYYY





Unauthorised reproduction infringes Crown copyright and may lead to prosecution or civil proceedings West Sussex County Council Licence No. 100018485





West Sussex County Council Highways & Transport The Grange Tower Street Chichester West Sussex PO19 1RH

MID SUSSEX DISTRICT: HURSTPIERPOINT AND SAYERS COMMON

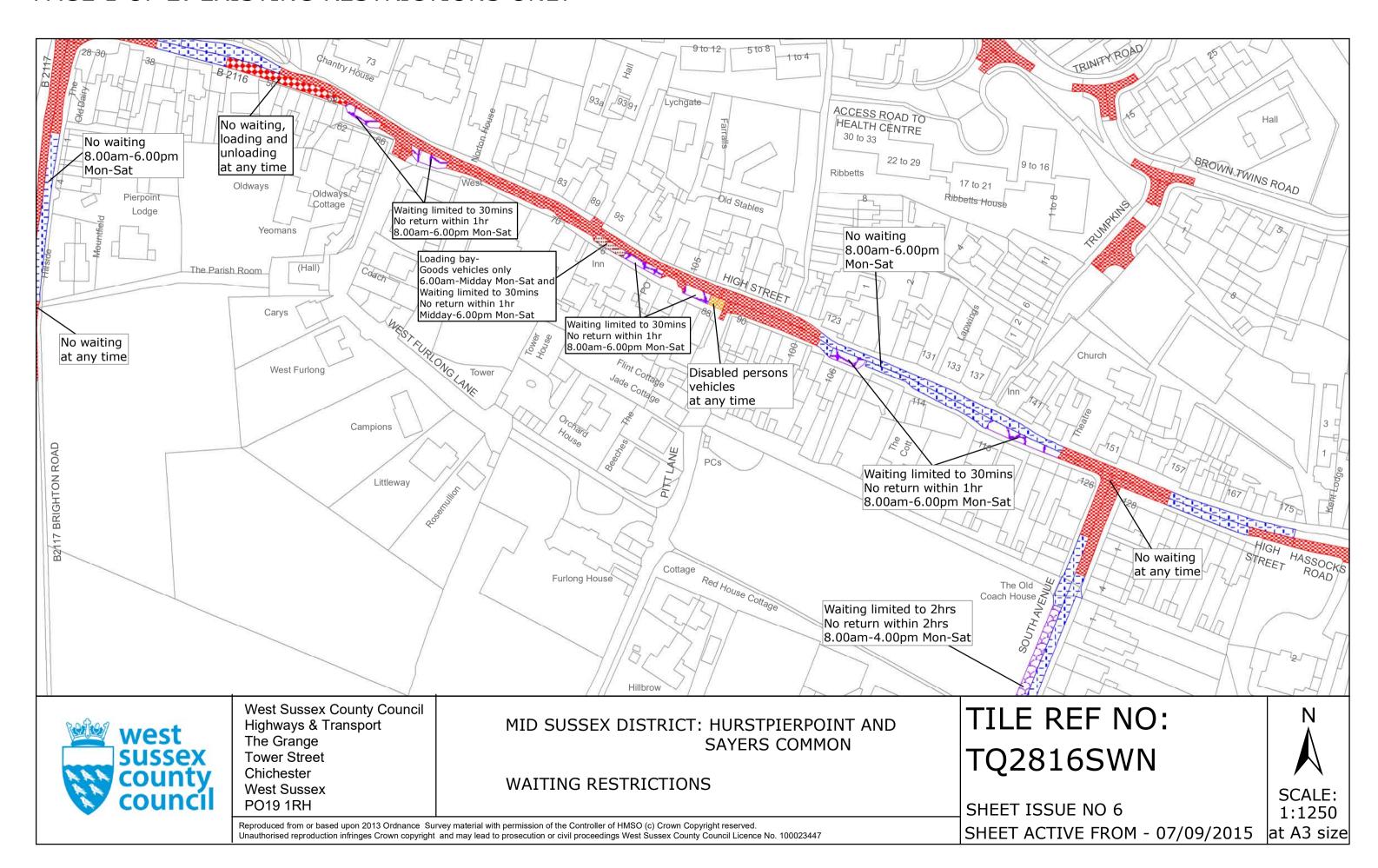
PROPOSED WAITING RESTRICTIONS (23.10.2023)

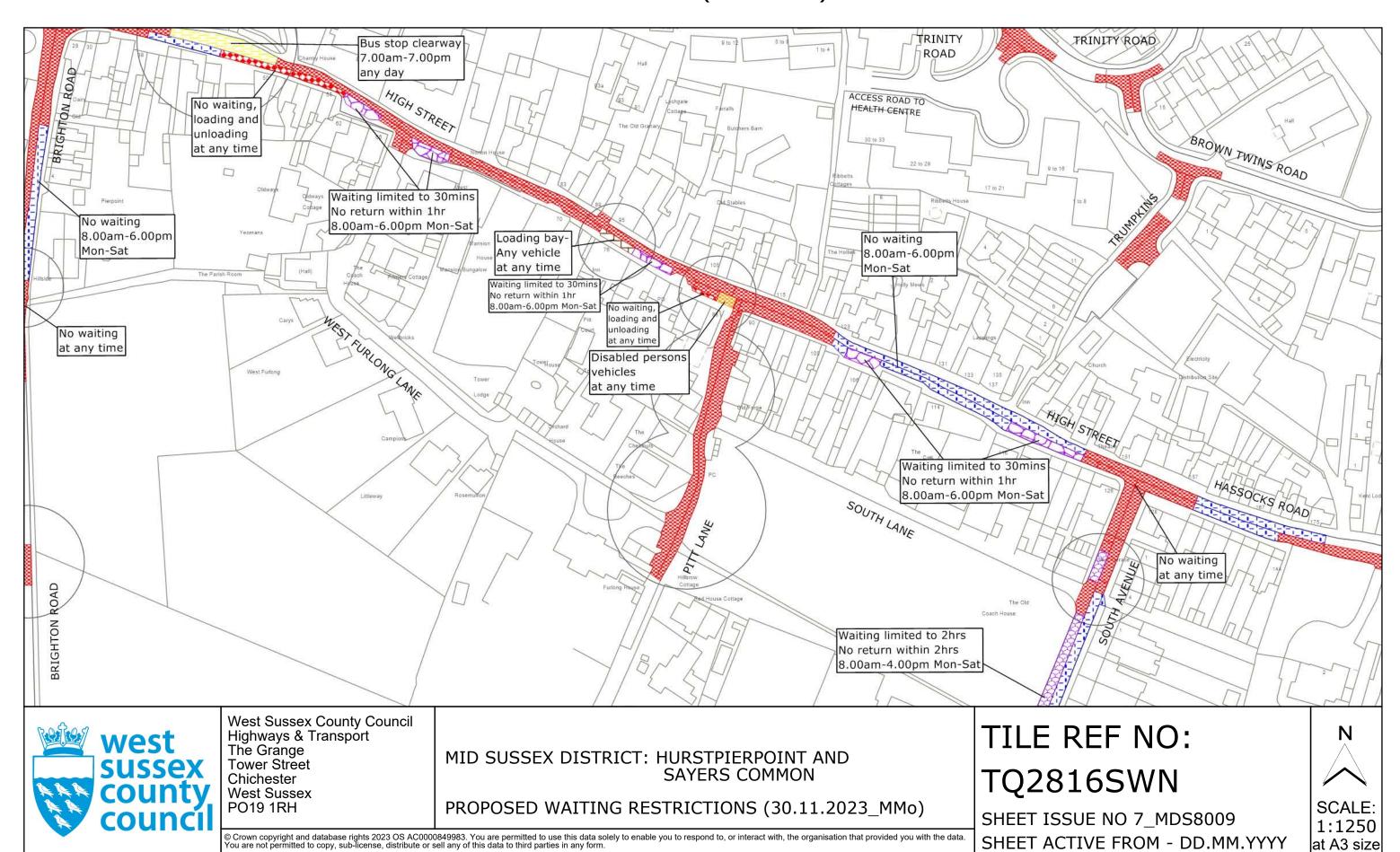
© Crown copyright and database rights 2023 OS AC0000849983. You are permitted to use this data solely to enable you to respond to, or interact with, the organisation that provided you with the data. You are not permitted to copy, sub-license, distribute or sell any of this data to third parties in any form.

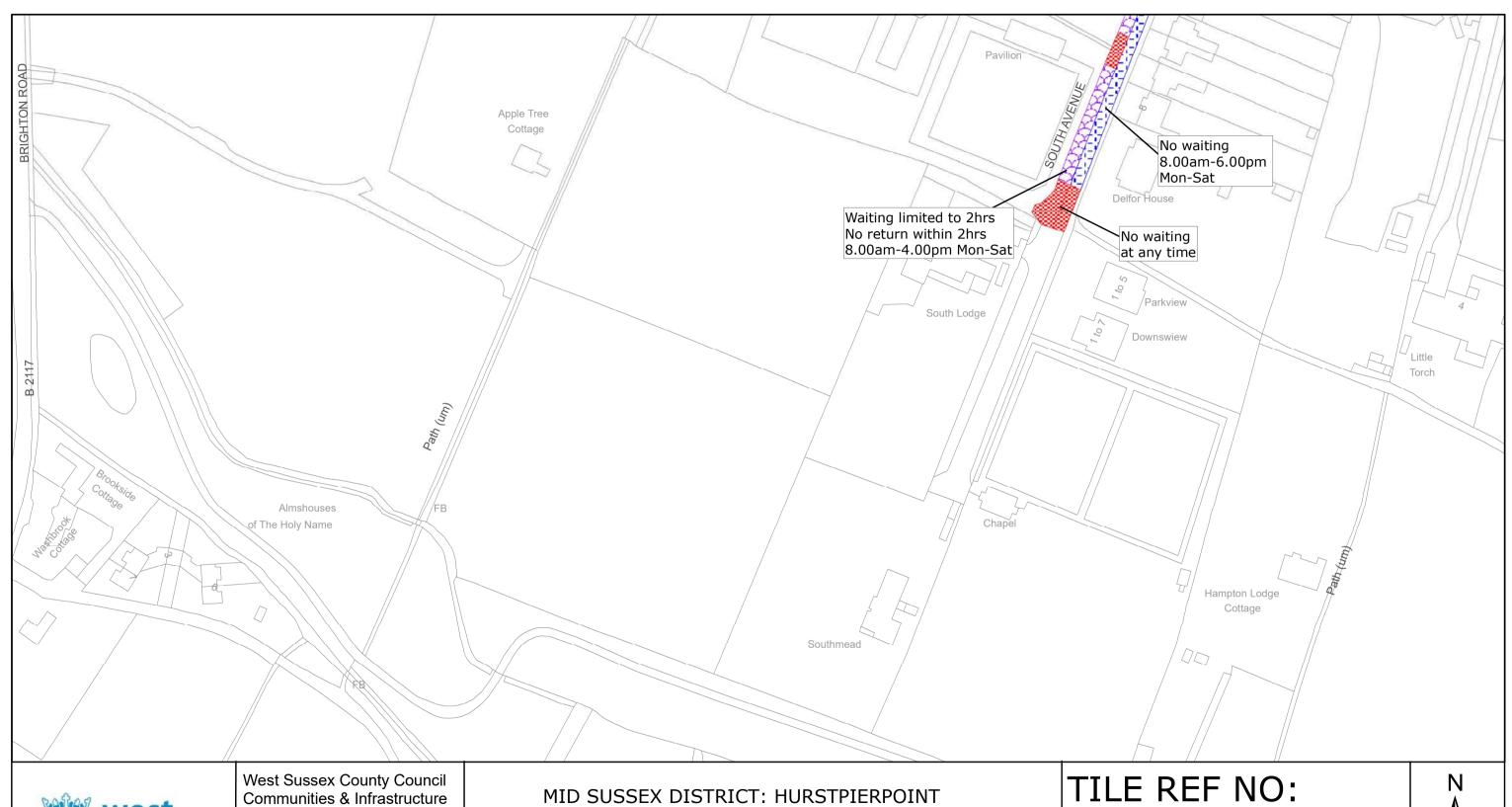
TILE REF NO: TQ2816NWS

SHEET ISSUE NO 7_MDS8009 SHEET ACTIVE FROM - DD.MM.YYYY











West Sussex County Council Communities & Infrastructure The Grange Tower Street Chichester West Sussex

PO19 1RH

MID SUSSEX DISTRICT: HURSTPIERPOINT AND SAYERS COMMON

WAITING RESTRICTIONS

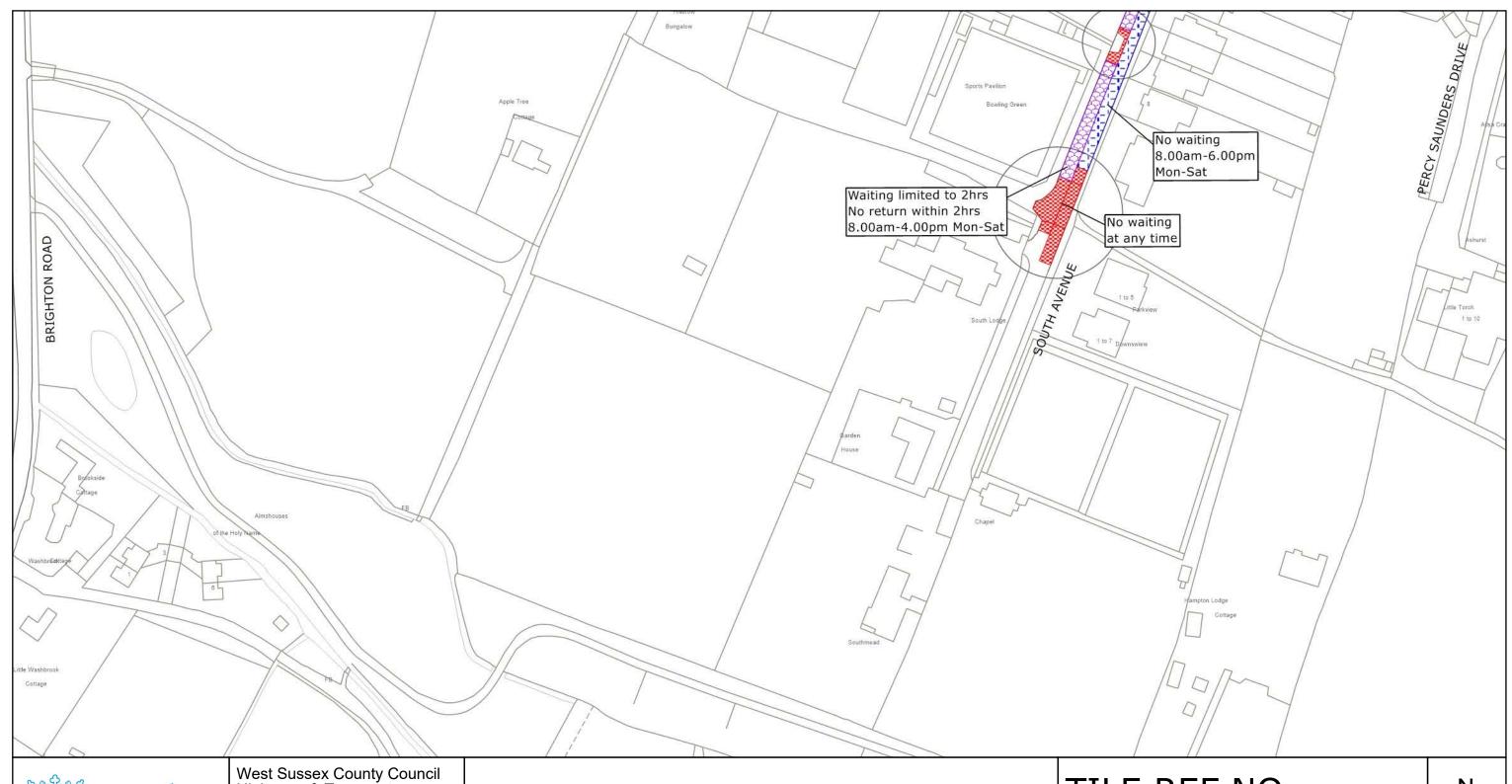
TILE REF NO: TQ2816SWS

SHEET ISSUE NO 3
SHEET ACTIVE FROM - 14/01/2013



Reproduced from or based upon 2010 Ordnance Survey mapping with permission of the Controller of HMSO (c) Crown Copyright reserved.

Unauthorised reproduction infringes Crown copyright and may lead to prosecution or civil proceedings West Sussex County Council Licence No. 100018485





West Sussex County Council Highways & Transport The Grange Tower Street Chichester West Sussex PO19 1RH

MID SUSSEX DISTRICT: HURSTPIERPOINT AND SAYERS COMMON

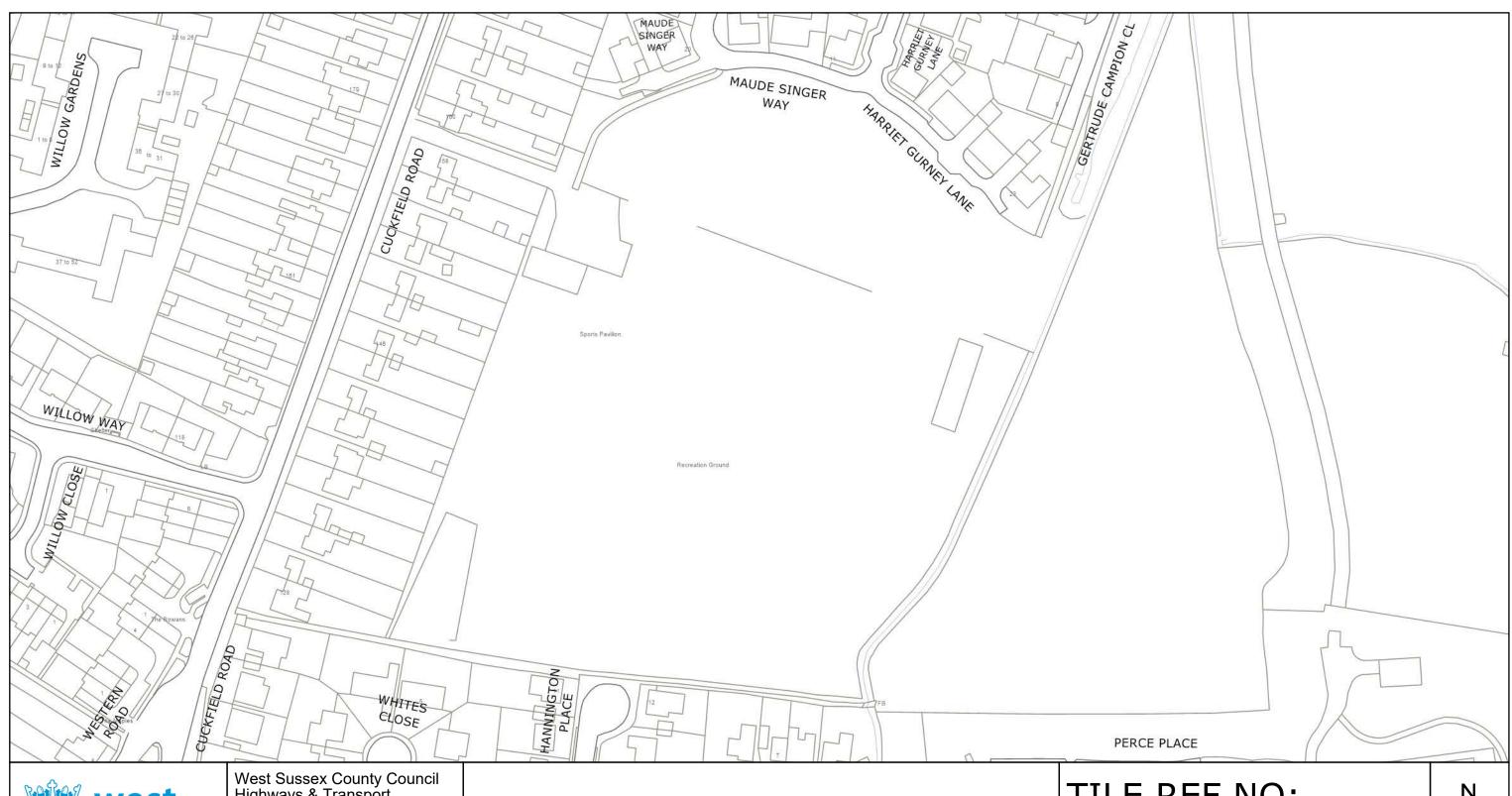
PROPOSED WAITING RESTRICTIONS (23.10.2023)

© Crown copyright and database rights 2023 OS AC0000849983. You are permitted to use this data solely to enable you to respond to, or interact with, the organisation that provided you with the data. You are not permitted to copy, sub-license, distribute or sell any of this data to third parties in any form.

TILE REF NO: TQ2816SWS

SHEET ISSUE NO 4_MDS8009 SHEET ACTIVE FROM - DD.MM.YYYY







West Sussex County Council Highways & Transport The Grange Tower Street Chichester West Sussex PO19 1RH

MID SUSSEX DISTRICT: HURSTPIERPOINT AND SAYERS COMMON

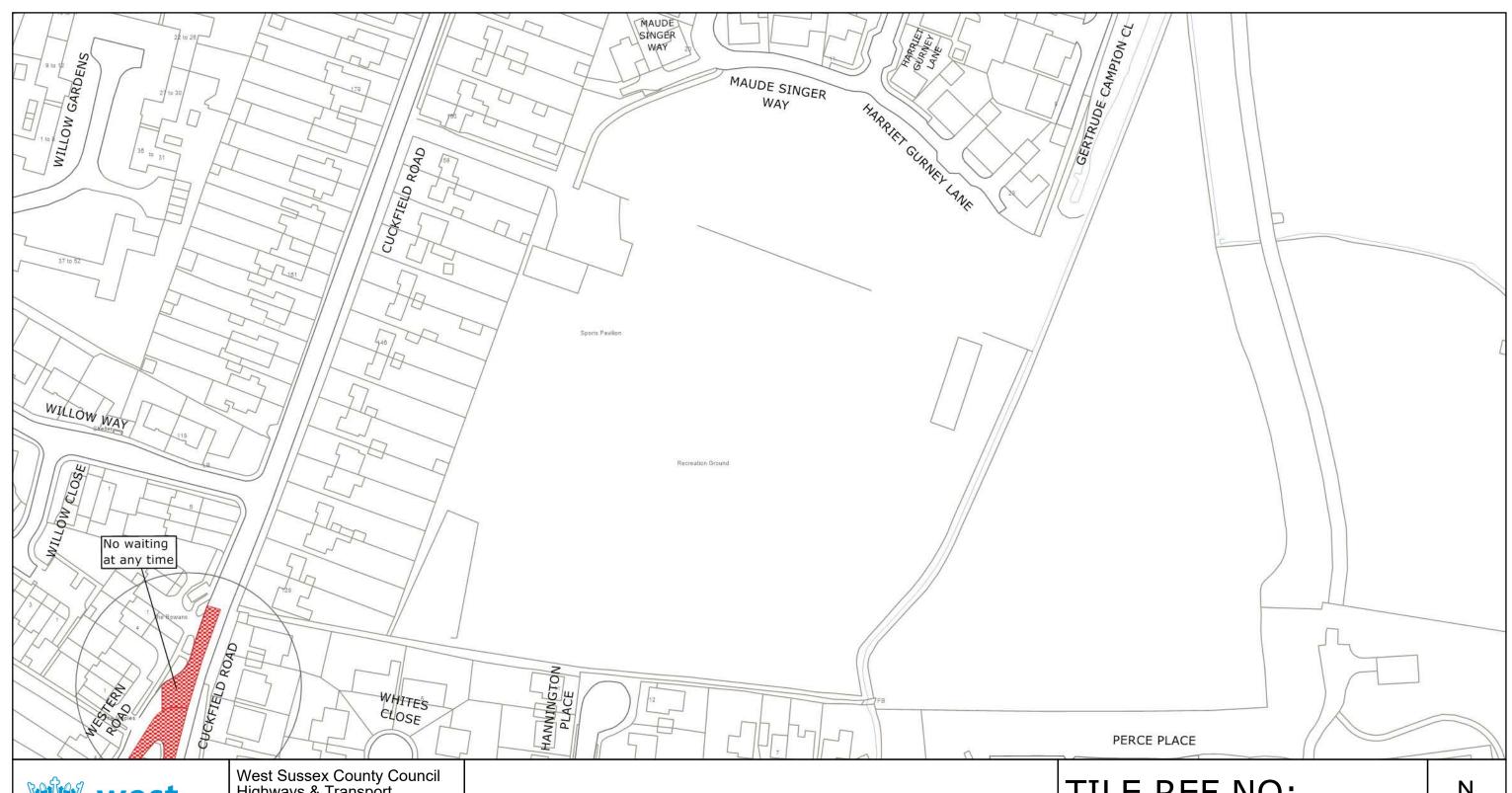
NO EXISTING WAITING RESTRICTIONS

© Crown copyright and database rights 2023 OS AC0000849983. You are permitted to use this data solely to enable you to respond to, or interact with, the organisation that provided you with the data. You are not permitted to copy, sub-license, distribute or sell any of this data to third parties in any form.

TILE REF NO: TQ2817SWN

SHEET ISSUE NO SHEET ACTIVE FROM -







West Sussex County Council Highways & Transport The Grange Tower Street Chichester West Sussex PO19 1RH

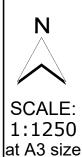
MID SUSSEX DISTRICT: HURSTPIERPOINT AND SAYERS COMMON

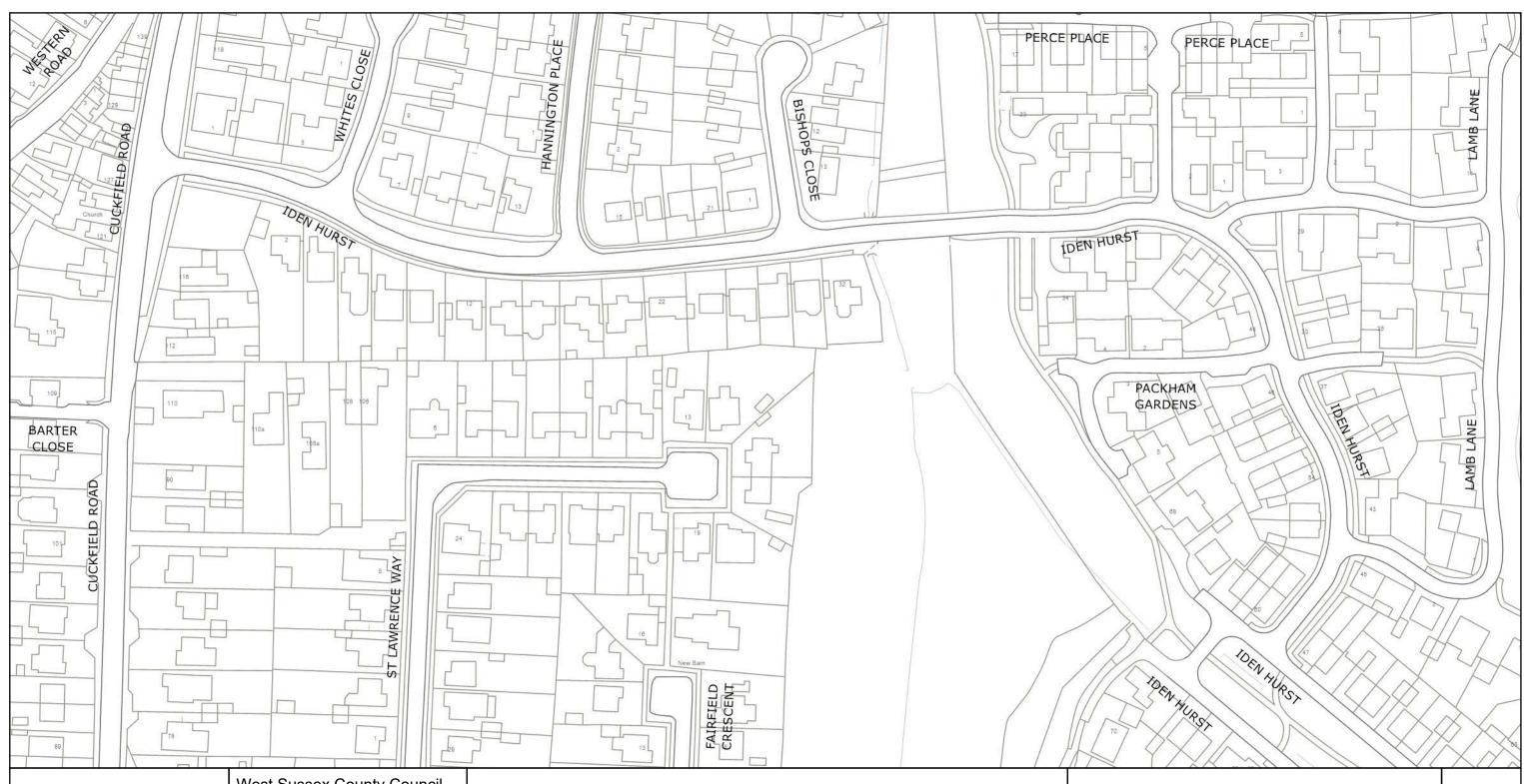
PROPOSED WAITING RESTRICTIONS (23.10.2023)

© Crown copyright and database rights 2023 OS AC0000849983. You are permitted to use this data solely to enable you to respond to, or interact with, the organisation that provided you with the data. You are not permitted to copy, sub-license, distribute or sell any of this data to third parties in any form.

TILE REF NO: TQ2817SWN

SHEET ISSUE NO 1_MDS8009 SHEET ACTIVE FROM - DD.MM.YYYY







West Sussex County Council
Highways & Transport
The Grange
Tower Street
Chichester
West Sussex
PO19 1RH

MID SUSSEX DISTRICT: HURSTPIERPOINT AND SAYERS COMMON

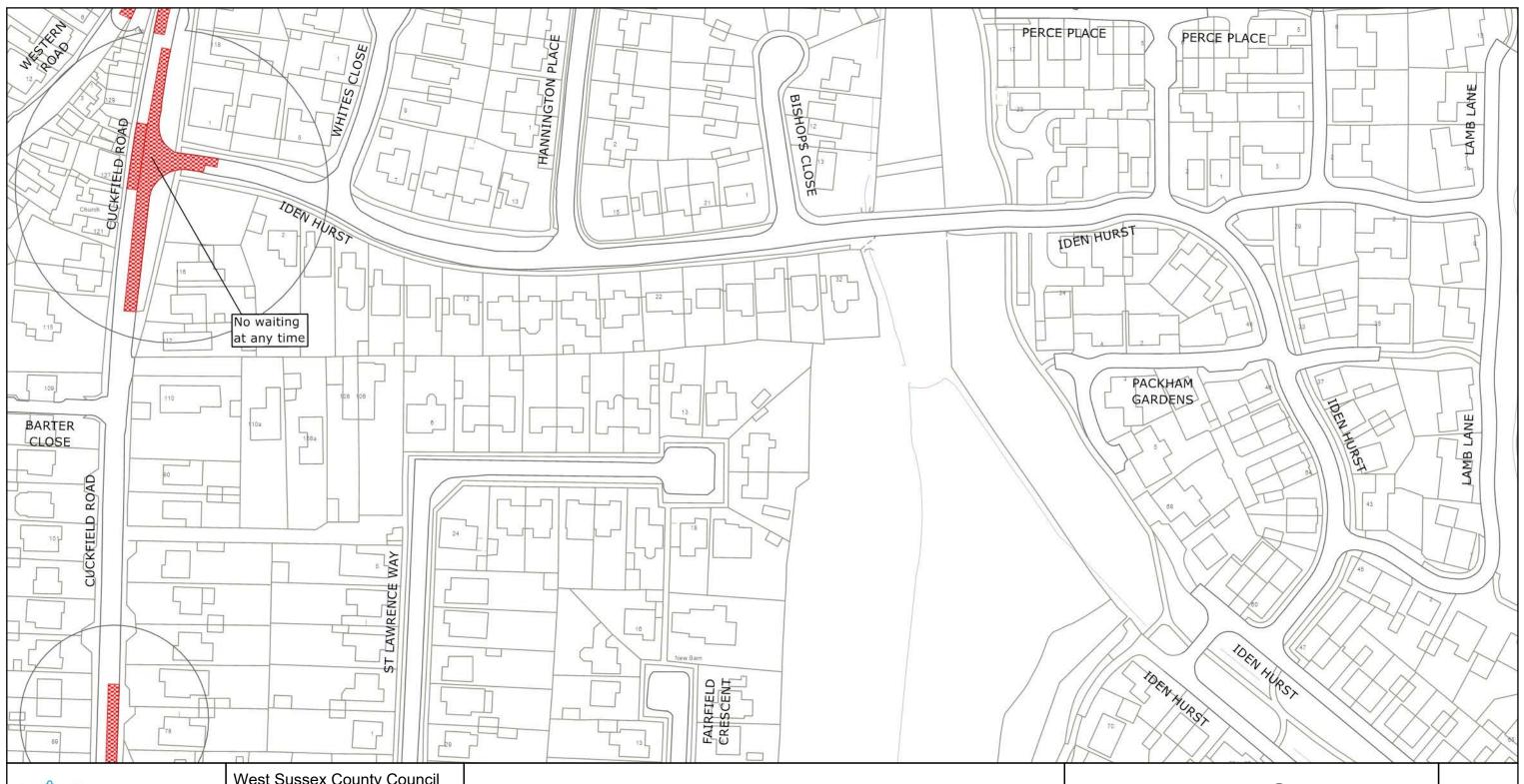
NO EXISTING WAITING RESTRICTIONS

© Crown copyright and database rights 2023 OS AC0000849983. You are permitted to use this data solely to enable you to respond to, or interact with, the organisation that provided you with the data. You are not permitted to copy, sub-license, distribute or sell any of this data to third parties in any form.

TILE REF NO: TQ2817SWS

SHEET ISSUE NO SHEET ACTIVE FROM -







West Sussex County Council Highways & Transport The Grange Tower Street Chichester West Sussex PO19 1RH

MID SUSSEX DISTRICT: HURSTPIERPOINT AND SAYERS COMMON

PROPOSED WAITING RESTRICTIONS (23.10.2023)

© Crown copyright and database rights 2023 OS AC0000849983. You are permitted to use this data solely to enable you to respond to, or interact with, the organisation that provided you with the data. You are not permitted to copy, sub-license, distribute or sell any of this data to third parties in any form.

TILE REF NO: TQ2817SWS

SHEET ISSUE NO 1_MDS8009 SHEET ACTIVE FROM - DD.MM.YYYY

